

ANJUMAN KHAIRUL ISLAM'S **POONA COLLEGE** OF ARTS, SCIENCE & COMMERCE CAMP, PUNE-411001

LABORATORIES AND RESEARCH FACILITIES



Geotagged Photos



A.K.I's P

OONA COLLEGE

OF ARTS SCIENCE & COMMERCI

C


LANGUAGE LAB



LANGUAGE LAB



LANGUAGE LAB



2390, K.B. Hidayatullah Rd, Katad Khana, Pune, Maharashtra 411001, India

Latitude 18.5056746°

Local 12:47:15 PM GMT 07:17:15 AM Longitude 73.8748012°

Altitude 0 meters Wednesday, 08-18-2021

DEPARTMENT OF CHEMISTRY



Department of Chemistry- Lab1



Department of Chemistry- Research Lab



Department of Chemistry- Lab3







2390, K.B. Hidayatullah Rd, Katad Khana, Pune, Maharashtra 411001, India

Latitude 18.5056746°

Local 12:47:15 PM GMT 07:17:15 AM Longitude 73.8748012°

Altitude 0 meters Wednesday, 08-18-2021

2390, K.B. Hidayatullah Rd, Katad Khana, Pune, Maharashtra 411001, India

Latitude 18.5056746°

Local 12:45:32 PM

Longitude 73.8748012° > Anor


Altitude 0 meters



Department of Chemistry- Seminar Hall



Department of Electronics- Lab1



Department of Electronics- Lab2



Department of Electronics- Lab3



Department of Electronics- Lab



Department of Electronics – PG section Lab2




Department of Electronics – PG section Lab1



Department of Electronics – Lab






Google

.... 4 GPS Map Ca Pune, Maharashtra, India Electronic lab,Poona College, 2389/3, New Modikhana, Bhawani Peth, Pune, Maharashtra 411042, India Lat 18.50581° Long 73.875156° 18/09/21 04:44 PM

01000





Department of Physics – Computer Lab



Maharashtra 411001. India

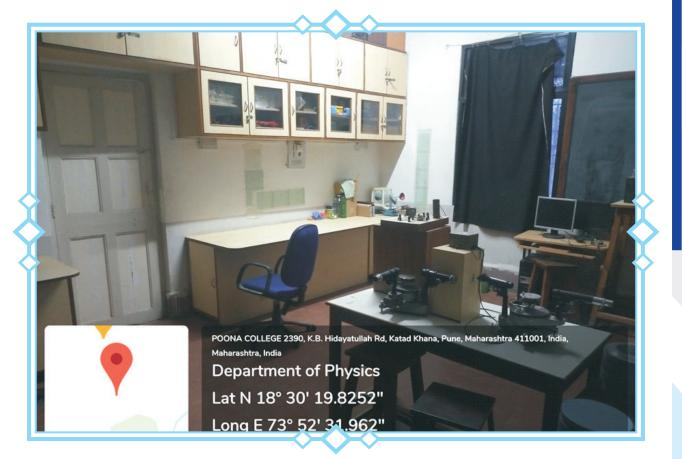


2289, near Azam campus, New Modikhana, Camp, Pune, Maharashtra 411001, India

Latitude 18.5068507° Longitude 73.8759037°

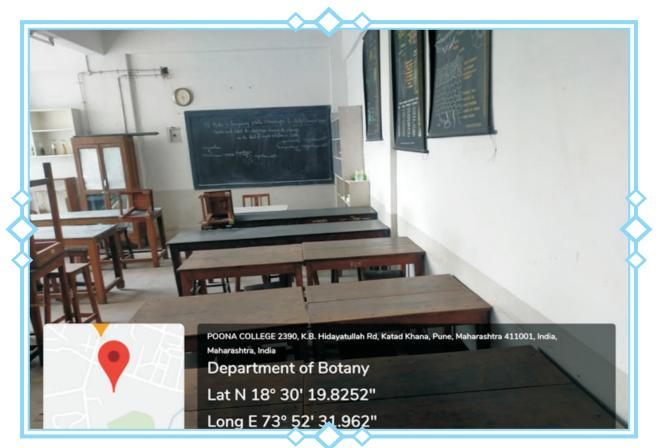






Department of Physics – Dark room

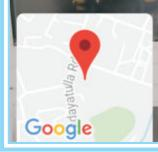
DEPARTMENT OF BOTANY



Department of Botany- Lab1



Department of Botany- Lab2




Pune, Maharashtra, India Botany, Poona College, 2389/3, New Modikhana, Bhawani Peth, Pune, Maharashtra 411042, India Lat 18.50581° Long 73.875156° 20/09/21 02:40 PM

GPS Map Ca









Local 02:08:54 PM GMT 08:38:54 AM Altitude 509.2 meters Wednesday, 08-18-2021

2390, K.B. Hidayatullah Rd, Katad Khana, Pune, Maharashtra 411001, India

Latitude 18.5056746° Longitude 73.8748012°

DEPARTMENT OF COMMERCE



Commerce Lab

DEPARTMENT OF ZOOLOGY



Department of Zoology-Lab1



Department of Zoology-Lab2

bhawani peth, opp. poona college, Pune, Maharashtra 411042, India

Latitude 18.505962°

Local 01:04:50 PM GMT 07:34:50 AM Longitude 73.8749529°

Altitude 508.6 meters Wednesday, 08-18-2021

bhawani peth, opp. poona college, Pune, Maharashti 411042, India

Latitude

Longitude

LAMINAR AIR FLOW











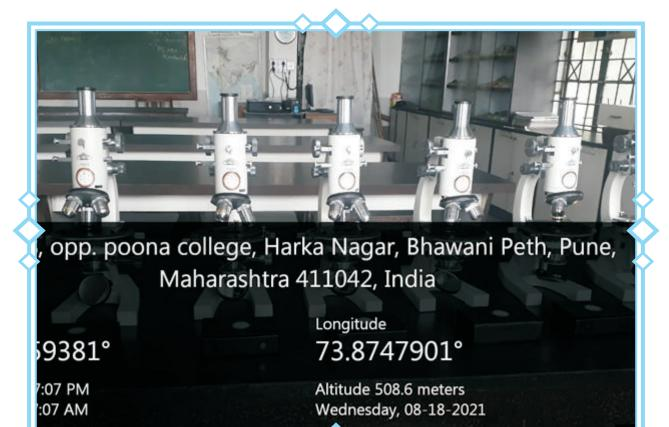





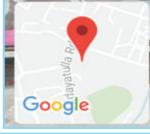
DEPARTMENT OF GEOLOGY



Department of Geology -Lab







Geology museum, Poona College, 2389/3, New Modikhana, Bhawani Peth, Pune, Maharashtra 411042, India Lat 18.50581° Long 73.875156° 20/09/21 02:43 PM











Open Air Auditorium





DEPARTMENT OF COMPUTER SCIENCE



Department of Computer Science - Lab I



Department of Computer Science – Lab II



Department of Computer Science – PG Lab

DEPARTMENT OF STATISTICS



Statistics Lab